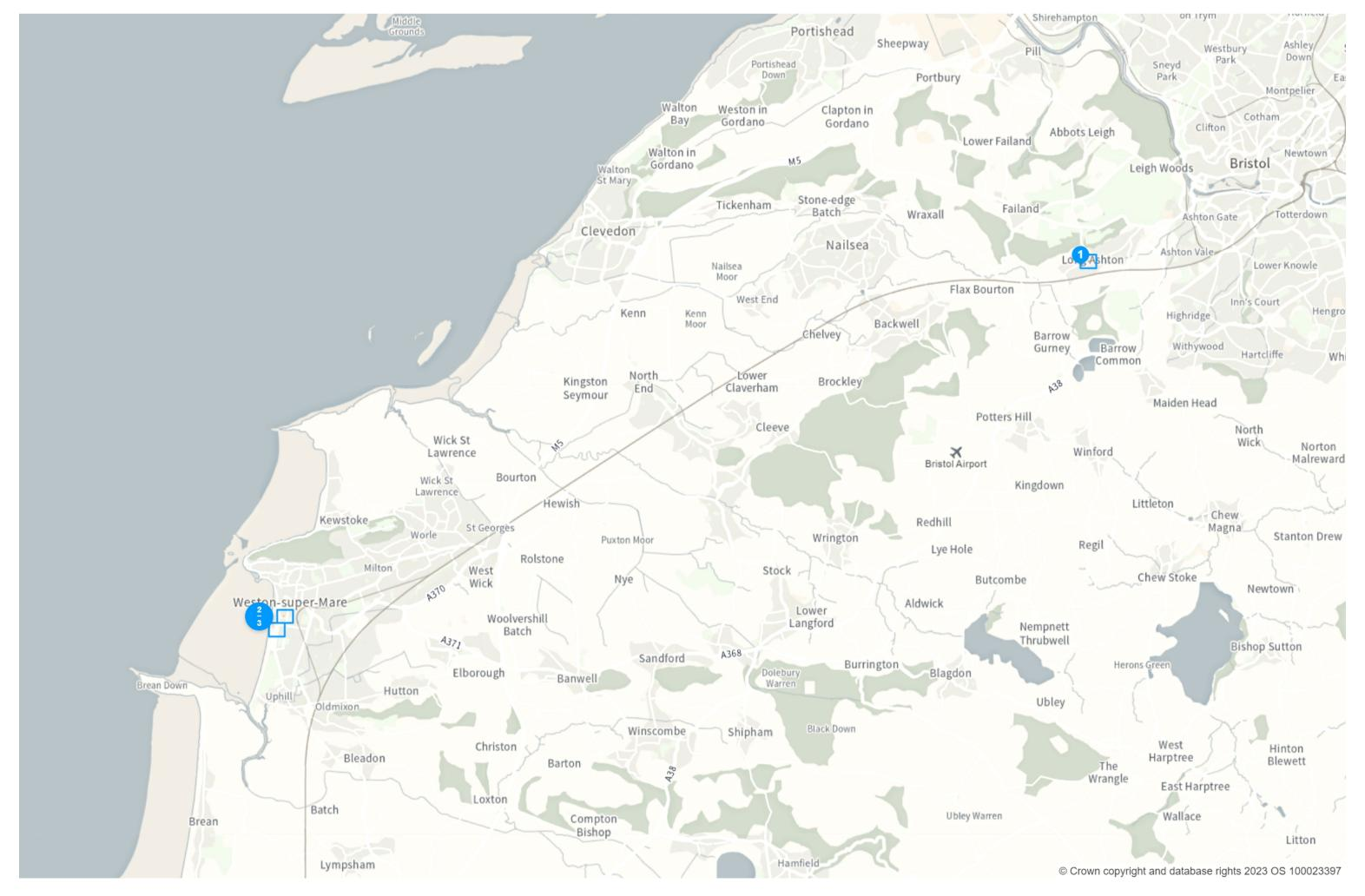
North Somerset: Variation 7 Long Ashton W-s-M



# **Static Order Guide**

# Map page indicator

Shows current map number against total and indicates if the legend is split over multiple pages eg. 2a, 2b, 2c

# Change type

Indicates whether restrictions have been Added, Modified or Removed

# **Coloured spots**

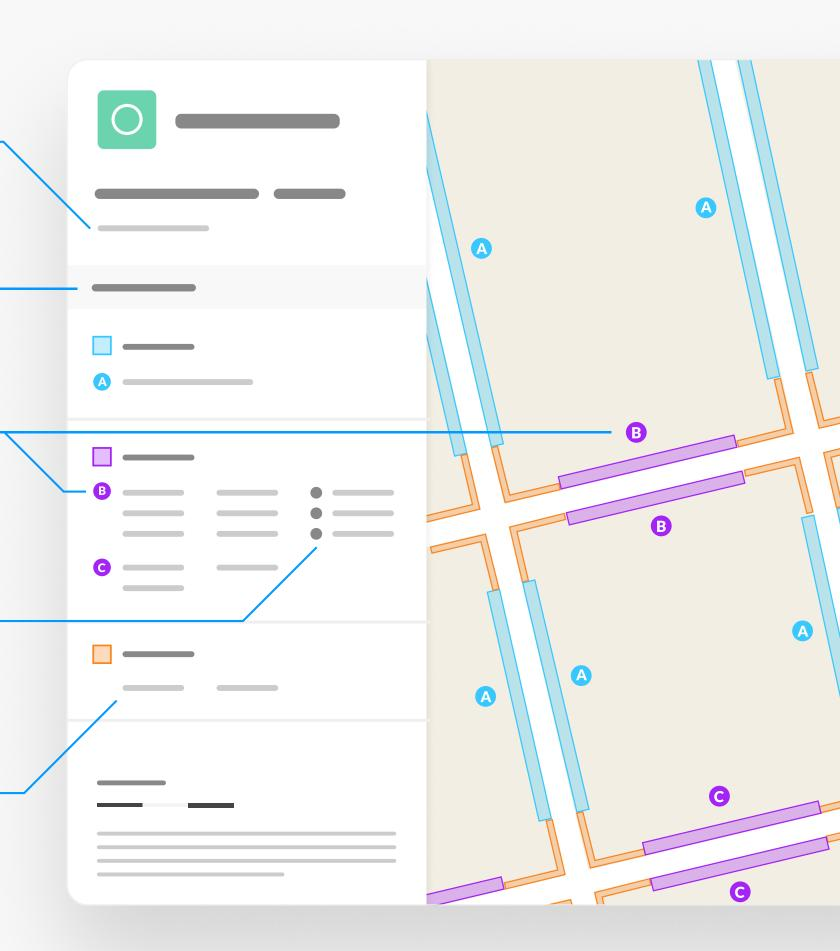
Restrictions with the same attributes are marked with a lettered spot

## **Restriction icons**

- ▶ Up to 🕦 Diesel surcharge 🗈 Event day

# **Restriction durations**

Where no months or weeks are specified, restrictions apply all month and all week





## Variation 7 Long Ashton W-s-M

Map 1 of 3

#### Added

Free parking place

#### Modified

No waiting at any time

B At all times

Free parking place

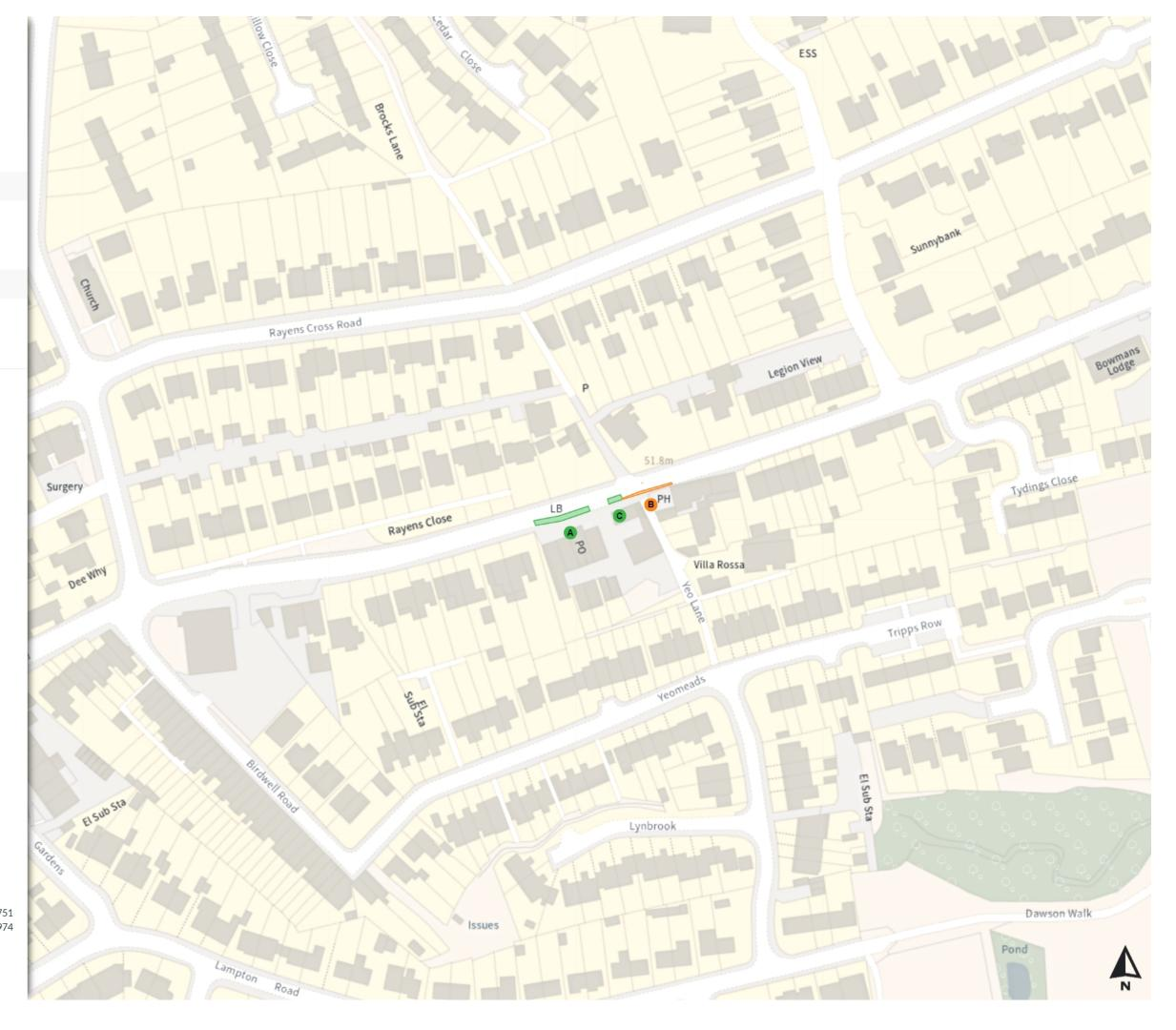
C At all times ⊕ 1h 2h

0 20 40 60m

Scale: 1:1250 North-West: 170425.166, 353710.751 South-East: 170041.82, 354141.974

© Crown copyright and database rights 2023 Ordnance Survey.

You are not permitted to copy, sub-license, distribute or sell any of this data to third parties in any form. Licence number 100023397





## Variation 7 Long Ashton W-s-M

Map 2 of 3

#### Added

No waiting at any time

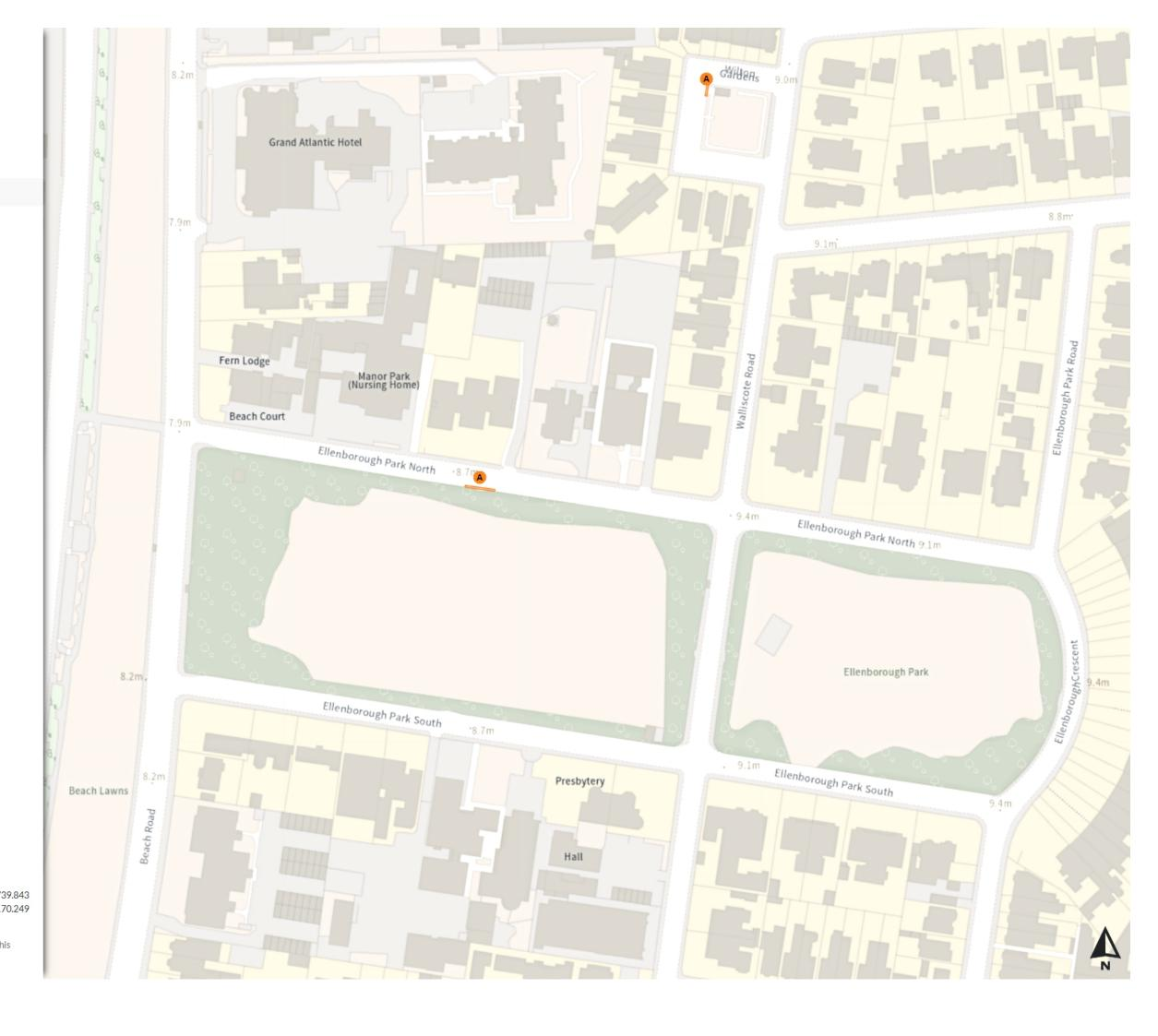
At all times

0 20 40 60m

Scale: 1:1250 North-West: 161040.416, 331739.843 South-East: 160654.495, 332170.249

© Crown copyright and database rights 2023 Ordnance Survey.

You are not permitted to copy, sub-license, distribute or sell any of this data to third parties in any form. Licence number 100023397





# Variation 7 Long Ashton W-s-M

Map 3 of 3

#### Modified

No waiting at any time

At all times

0 20 40 60r

Scale: 1:1250 North-West: 160674.164, 331507.16 South-East: 160288.196, 331937.581

© Crown copyright and database rights 2023 Ordnance Survey.

You are not permitted to copy, sub-license, distribute or sell any of this data to third parties in any form. Licence number 100023397

